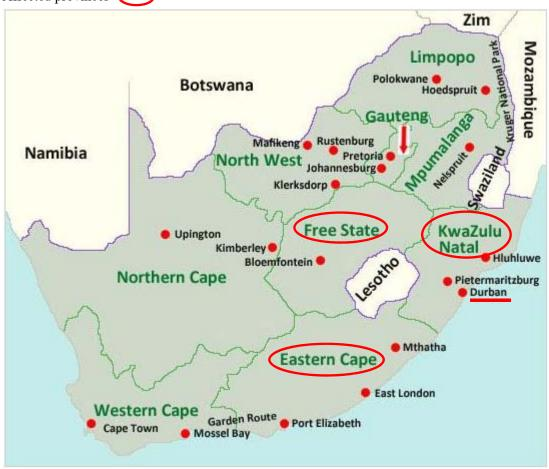
Republic of South Africa

FLOODS and LANDSLIDES

Most Affected Areas	Republic of South Africa Kwazulu-Natal Province: Durban Eastern Cape Province: Port St. Johns Free State Province	Death Toll	87
Date of Occurrence	April 21, 2019	Missing	No data
Outline	Heavy rain caused deadly floods and landslides in the south eastern part of the country. More than 1,000 people had to leave their houses. Kwazulu-Natal was the most affected with massive damage to infrastructure.		

Affected provinces





Source: http://taxomita.com/south-africa-map-outline/south-africa-map-outline-map-of-south-africa/



Storms and rain caused major damage in Durban area

April 21, 2019

(KwaZulu-Natal,

Department of Cooperative Governance and Traditional Affaires))

Source: http://floodlist.com/africa/south-africa-floods-kzn-eastern-cape-april-2019


Flood Situation in Umlazi, Durban as of April 23 (International Disaster Charter)



 $\textbf{Source:}\ \underline{\text{https://disasterscharter.org/image/journal/article.jpg?img_id=1736904\&t=1556528956002}$




Before and After photos of Heron Street, Durban (International Disaster Charter)



Source: https://disasterscharter.org/image/journal/article.jpg?img_id=1736804&t=1556528648865

Before and After photos of Umlazi River in KuwaZulu-Natal (International Disaster Charter)



Source: https://disasterscharter.org/image/journal/article.jpg?img_id=1737149&t=1556530356114

